

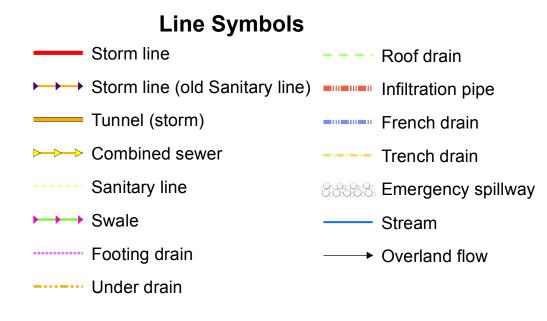
Barnard, VT

DEC Stormwater Infrastructure Mapping Project

This map shows the connectedness of the stormwater infrastructure and was compiled from various sources including Town plans, WWMD plans, Stormwater permit plans, municipal member knowledge, field data, and a mapping grade GPS.

This map is for illustrative purposes only. The accuracy of the data layers shown on this map are limited by the accuracy of the source materials and field data collection. No warranty as to the accuracy or the usefulness of the data is expressed or implied. It is meant to be used as a planning level tool only.

Legend



Point Symbols

- Catchbasin
- Dry Well
- Drop Inlet
- Grate/Curb Inlet
- Yard drain
- CB tied to sanitary sewer
- Junction Box
- Stormwater Manhole
- Outfall
- Pipe Cross (not connected)

Stormwater Areas Existing Area Proposed Area

→ Proposed Storm line

Unknown Point

Information Point

Culvert inlet

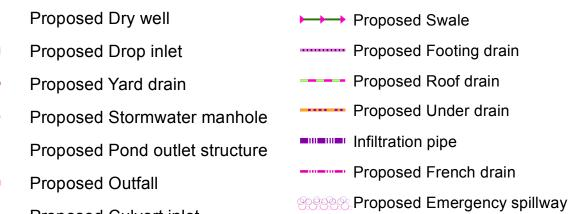
Retrofit

Culvert outlet

Pond outlet structure

■ Treatment feature

Proposed Point and Line Symbols

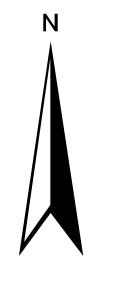


- Proposed Culvert inlet
- Proposed Culvert outlet

0.075

0.15

Miles



Creator: David Ainley, Jim Pease
DEC - WMD - Ecosystem Restoration Program
Print Date: 12/15/2015
Data Sources: VTRANS Roads Data, VT Hydrography
Data Set, DEC Stormwater Database
Imagery Source: VCGI Best Available

